

## Large Scale Residential Development at Ratoath, Co. Meath Stage 1 Road Safety Audit

Marshall Yards Development Company Ltd.

May 2**02**4

# Large Scale Residential Development at Ratoath, Co. Meath

## **Stage 1 Road Safety Audit**

May 2024

#### Notice

This document and its contents have been prepared and are intended solely for Marshall Yards Development Company Ltd.'s information and use in relation to the Large Scale Residential Development at Ratoath, Co. Meath.

Traffico assumes no responsibility to any other party in respect of or arising out of or in connection with this document and / or its contents.

#### **Document History**

JOB NUMBER: 240048			DOCUMENT REF: 240048RPT001_RSA1_Rev_1			
1	Final Issue	MD	СР	MD	MD	31 May 2024
0	Draft Issue	MD	СР	MD	MD	23 May 2024
Revision	Purpose Description	Originated	Checked	Reviewed	Authorised	Date

## Contents

Secti	ion	Page		
1.	Introduction	2		
1.1	Report Context	2		
	Details of Site Inspections	2		
	The Road Safety Audit Team	2		
1.4	Design Drawings Examined as Part of the Audit Process	2		
1.5	Road Safety Audit Compliance	2		
2.	Road Safety Issues Identified	4		
2.1	Problem: Facilitating Need for Pedestrians to Cross	4		
2.2	Problem: Guidance for Drivers at Lane Drop / Merge Point	4		
2.3 2.4	Problem: Conflicts for Pedestrians Joining the Public Footpath Problem: Access Approach Geometry & Opposition Conflicts	5 5		
2. <del>4</del> 3.	Team Statement	6		
<b>3</b> .1	Certification & Purpose	<b>6</b>		
3.1	Implementation of RSA Recommendations	6		
3.3	Road Safety Audit Team Sign-Off	6		
4.	Designers Response	7		
4.1	How the Designer Should Respond to the Road Safety Audit	7		
4.2	Returning the Completed Feedback Form	7		
List of <sup>-</sup>	Tables			
Table 1	.1 – Site Inspection Details	2		
Table 1	.2 – Audit Team Details	2		
Table 1	.3 – Designers Drawing List	2		
List of I	Figures			
Figure 2	2.1 – Key Desire Line for People Walking to / from the Main Access	4		
Figure 2.2 – Angular Directional Change in Nearside Kerb Line				
-	2.3 – Pedestrian Approaching the Crossing from Internal Footpath (Red Arrow)	5		
-	<ul> <li>2.4 – Possible Opposition Conflict Scenario at Access Connection Point to Public Road</li> <li>4.1 – Road Safety Audit Sign-Off and Completion Process</li> </ul>	5 7		

### Appendices

Append	dix A	8
A.1	Road Safety Audit Feedback Form	8

## 1. Introduction

### 1.1 Report Context

This report describes the findings of a Stage 1 Road Safety Audit associated with the Large Scale Residential Development at Ratoath, Co. Meath.

The Audit has been completed by Traffico Ltd. on behalf of Marshall Yards Development Company Ltd.

### 1.2 Details of Site Inspections

Date	Daylight / Darkness	Weather & Road Conditions		
Wednesday 8 <sup>th</sup> May 2024	Daylight	Sunny with dry road pavements.		

Table 1.1 – Site Inspection Details

### 1.3 The Road Safety Audit Team

The members of the Road Safety Audit Team have been listed following:

Status	Name / Qualifications	TII Auditor Reference No:
Audit Team Leader (ATL)	Martin Deegan BEng(Hons) MSc CEng MIEI	MD101312
Audit Team Member (ATM)	Colin Prendeville BEng(Hons) CEng MIEI CIHT	CP3369500
Audit Trainee (AT)	-	-

Table 1.2 – Audit Team Details

### 1.4 Design Drawings Examined as Part of the Audit Process

The following drawing(s) were examined as part of the Road Safety Audit (RSA) process:

#### Table 1.3 – Designers Drawing List

Drawing No.	Drawing Title	Revision
2334-DOB-XX-SI-DR-C-500	Proposed Site Layout	P06
2334-DOB-XX-SI-DR-C-501	Proposed Site Layout Sheet 1	P06
2334-DOB-XX-SI-DR-C-502	Proposed Site Layout Sheet 2	P06

### 1.5 Road Safety Audit Compliance

#### Procedure and Scope

This Road Safety Audit has been carried out in accordance with the procedures and scope set out in TII publication number GE-STY-01024 - Road Safety Audit.

As part of the road safety audit process, the Audit Team have examined only those issues within the design which relate directly to road safety.

#### **Compliance with Design Standards**

The road safety audit process is not a design check, therefore verification or compliance with design standards has not formed part of the audit process.

#### **Minimizing Risk of Collision Occurrence**

All problems described in this report are considered by the Audit Team to require action in order to improve the safety of the scheme and minimise the risk of collision occurrence.

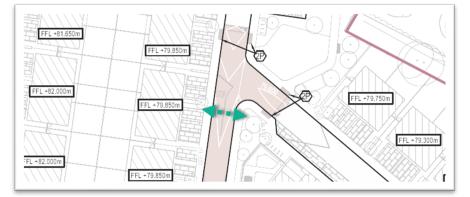
## 2. Road Safety Issues Identified

### 2.1 Problem: Facilitating Need for Pedestrians to Cross

#### Location: Internal Street T-Junction Near Main Access

Failing to cater for this key pedestrian desire line connecting the main access to the site could result in slips, trips and progression issues for mobility impaired road users.

Figure 2.1 – Key Desire Line for People Walking to / from the Main Access



#### Recommendation

An appropriate pedestrian crossing should be provided at the location described above.

### 2.2 Problem: Guidance for Drivers at Lane Drop / Merge Point

#### Location: Eastbound Exit from New Signal Controlled Junction

Drivers in Lane 1 approaching the merge from dual to single lanes will take guidance from the nearside kerb line, which appears faceted (or changes direction in a sharp angular manner). This could increase the risk of side swipe type collisions here, particularly in free-flow conditions.

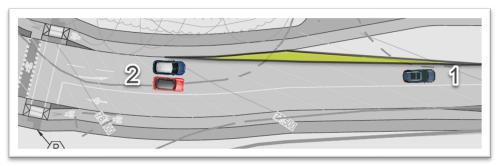


Figure 2.2 – Angular Directional Change in Nearside Kerb Line

#### Recommendation

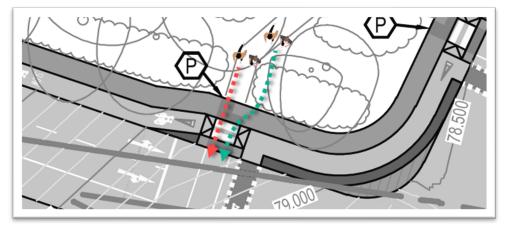
The alignment of the nearside kerb line should be adjusted to provide a smooth and predictable transition from dual lanes to a single lane.

#### 2.3 Problem: Conflicts for Pedestrians Joining the Public Footpath

#### Internal Footpath Connection to South-East Corner of Main Site Location:

Pedestrians approaching a green pedestrian crossing light may cross the footpath and cycle track without checking for approaching walkers and cyclists. This could increase the risk of conflict between pedestrians and cyclist at this location.

Figure 2.3 – Pedestrian Approaching the Crossing from Internal Footpath (Red Arrow)



#### Recommendation

The internal footpath connection point should be offset to the right (see green arrow above), to encourage pedestrians to look towards the footpath and cycle track they are about to cross.

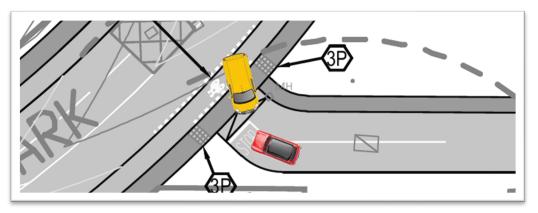
#### 2.4 Problem: Access Approach Geometry & Opposition Conflicts

#### Location:

#### **Private Access - Southbound Exit from New Signal Controlled Junction**

The low radius horizontal curve immediately in advance of the stop line could lead to Stop line 'overshoots' and opposition type conflicts between vehicles entering and exiting the access simultaneously.

Figure 2.4 – Possible Opposition Conflict Scenario at Access Connection Point to Public Road



#### Recommendation

The radius of the horizontal curve immediately in advance of the stop line should be increased to mitigate the risk described.

## 3. Team Statement

### 3.1 Certification & Purpose

We certify that we have examined the drawing(s) listed in Chapter 1 of this Report.

#### Sole Purpose of the Road Safety Audit

The Road Safety Audit has been carried out with the sole purpose of identifying any features of the design which could be removed or modified to improve the road safety aspects of the scheme.

### 3.2 Implementation of RSA Recommendations

The problems identified herein have been noted in the Report together with their associated recommendations for road safety improvements.

We (the Audit Team) propose that these recommendations should be studied with a view to implementation.

#### Audit Team's Independence to the Design Process

No member of the Audit Team has been otherwise involved with the design of the measures audited.

Signed:

Date:

### 3.3 Road Safety Audit Team Sign-Off

#### **Martin Deegan**

Audit Team Leader Road Safety Engineering Team

traffico

#### **Colin Prendiville**

Audit Team Member Road Safety Engineering Team

traffico

Date: 23<sup>rd</sup> May 2024

Colin Prenclein llo Signed:

Martin Deegn

23<sup>rd</sup> May 2024

## 4. Designers Response

### 4.1 How the Designer Should Respond to the Road Safety Audit

The Designer should prepare an Audit Response for each of the recommendations using the Road Safety Audit Feedback Form attached in Appendix A.

When completed, this form should be signed by the Designer and returned to the Audit Team for consideration. See flow-chart following for further description.



Figure 4.1 – Road Safety Audit Sign-Off and Completion Process

### 4.2 Returning the Completed Feedback Form

The Designer should return the completed Road Safety Audit Feedback Form attached in Appendix A of this report to the following email address:

Email address: <u>martin@traffico.ie</u>

The Audit Team will consider the Designer's response and reply indicating acceptance or otherwise of the Designers response to each recommendation.

#### **Triggering the Need for an Exception Report**

Where the Designer and the Audit Team cannot agree on an appropriate means of addressing an underlying safety issue identified as part of the audit process, an Exception Report must be prepared by the Designer on each disputed item listed in the audit report.

## Appendix A

A.1 Road Safety Audit Feedback Form

## **Road Safety Audit Feedback Form**

Scheme: Large Scale Residential Development at Ratoath, Co. Meath

Audit Stage: Stage 1 Road Safety Audit

Audit Date: 23<sup>rd</sup> May 2024

Problem Reference (Section 3)	Designer Response Section			Audit Team Response Section
	Problem Accepted (yes / no) Recommended Measure Accepted (yes / no)		Alternative Measures Accepted ( yes / no )	
3.1	Yes	Yes	A pedestrian crossing point has been added at the subject location. Please refer to the updated DOBA Drawing 2334-DOB-XX-SI- DR-C-0500-0502.	Comment noted with thanks.
3.2	Yes	Yes	The alignment of the road has been changed at a location immediately east of the proposed new junction and the pinch point has been removed. Please refer to the updated DOBA Drawing 2334-DOB-XX-SI-DR-C-0500-0502.	Comment noted with thanks.
3.3	Yes	Yes	The alignment of the footpath has been changed to be off-center from the crossing point at this junction. Please refer to the updated DOBA Drawing 2334-DOB-XX-SI-DR-C-0500-0502.	Comment noted with thanks.
3.4	Yes	Yes	The kerb radii immediately east of the Stop Sign have been increased to flatten out the approach angle and mitigate any possible conflicts. Please refer to the updated DOBA Drawing 2334-DOB-XX-SI-DR-C-0500-0502.	Comment noted with thanks.

\*The Designer should complete the Designer Response Section above, then fill out the designer details below and return the completed form to the Road Safety Audit Team for consideration and signing.

Designer's Name:	Andy Kotze	Designer's Signature:	That	Date:	28/05/2024
Employer's Name:	Justin Farrelly	Employer's Signature:	Junto prelly	Date:	28/05/2024
Audit Team's Name:	Martin Deegan	Audit Team's Signature:	Met leg	Date:	31 May 2024

### traffico

e: hello@traffico.ie w: www.traffico.ie